







Dorset









Working Together for the Health of the Highlands









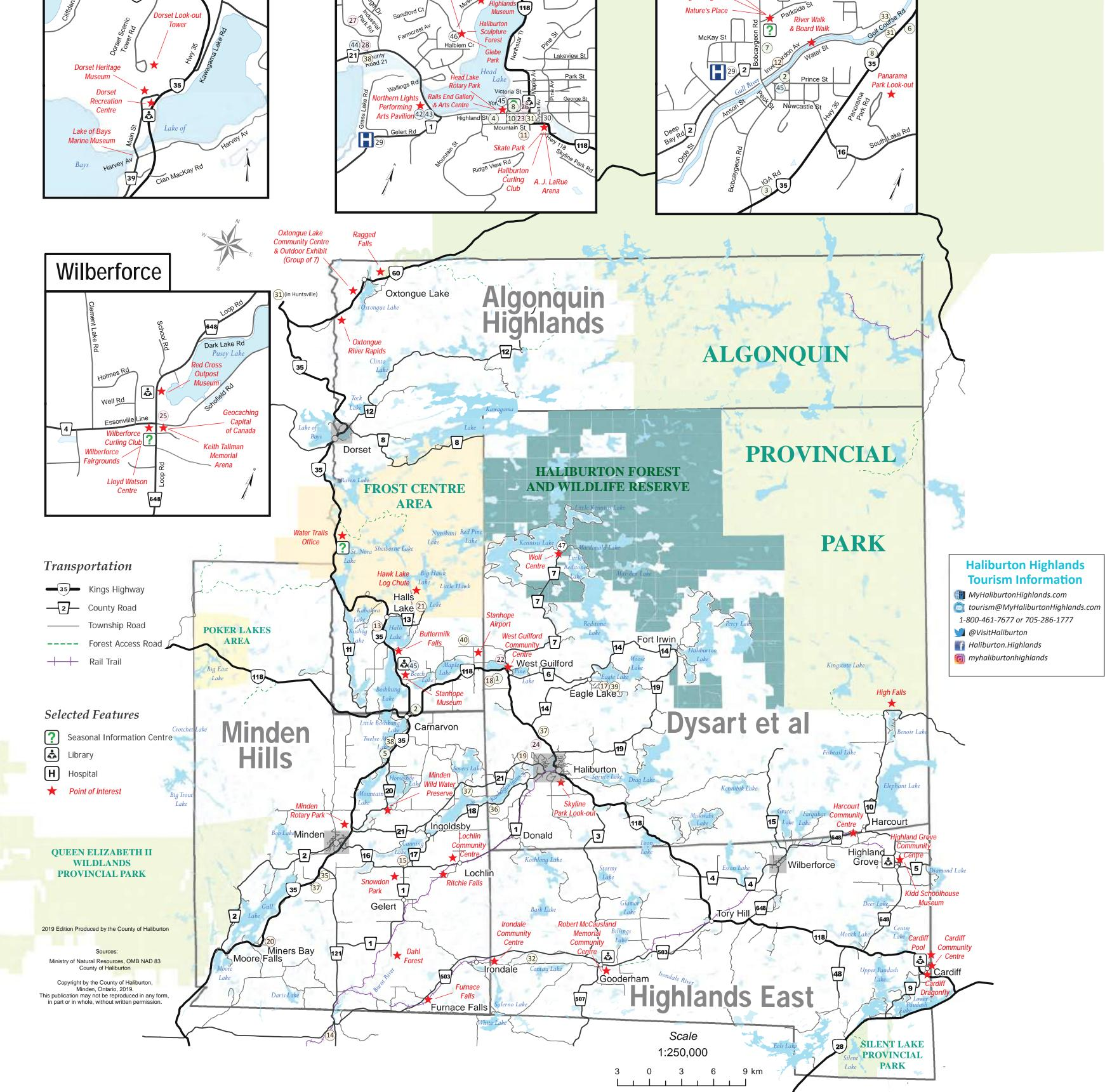









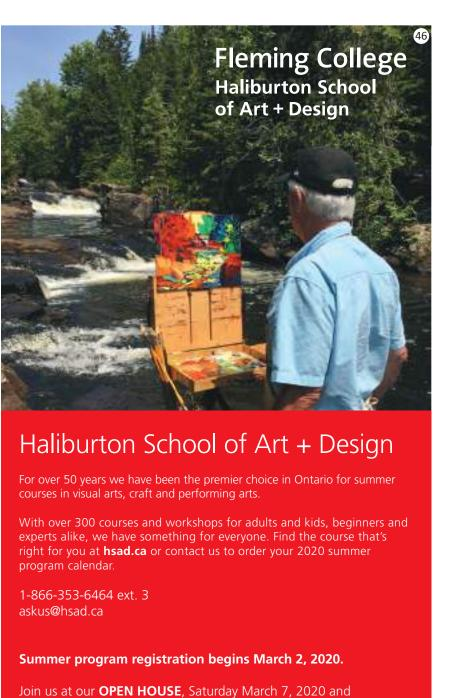




Haliburton Village

Minden Village









#### OME DISCOVER The Municipality of Dysart et al in the Heart of the Haliburton Highlands. EXPLOR HERE AGE IS only a state of mind and natural recreation and cultural opportunities are endless. TA HETHER YOU WANT to explore our lakes, test your skills on a world class skatepark, get into hockey, tour an art gallery, create your own masterpiece, watch a great show or perform on stage yourself... Dysart et al provides limitless opportunities to get involved for every interest and every stage of life. www.dysartetal.ca

# **Driving Route Descriptions**

Haliburton Gold Loop (Green Rou norelines to Hilltop Ride (Yellow Route)

oprox. 1 hour, 15 minutes - 85 km Approx. 2 hours - 128 kr llowing the Kashagawigamog While on this driving tour, stop by the Haliake shoreline and up through the narrow burton Highlands Fish Hatchery to discover Haliburton Gold". The Gold are a Haliburton hills of Eagle Lake. Experience 'cottage counlake trout – one of the purest strains of the Enjoy the ride, watch for wildlife and abide by lake trout in the world, a glacial relict!

try' at its finest.

safety rules of the road.

Algonquin Loop Tour (Orange Route)

This striking tour is sure to catch your at-

tention. From the wildlife, scenic-rock cuts

and plentiful shorelines, there will be lots of

Approx. 3 1/2 hours - 272 km

Instagram-worthy photo ops.

Selected Features

1 Point of Interest

Point of Interest & Trail Head

Shoreline to Hilltop Ride

Algonquin Loop Tour

Haliburton Gold Loop

Rail Trail Tour

The Wolf Run

Transportation

—(35)— Kings Highway

County Road

----- Township Road

Rail Trail

---- Forest Access Road

Ministry of Natural Resources, OMB NAD 83 County of Haliburton

Copyright by the County of Haliburton, Minden, Ontario, 2019
This publication may not be reproduced in any form, in part or in whole, without written permission.

QUEEN ELIZABETH II WILDLANDS PROVINCIAL PARK

1:200,000

To Toronto

(177 km)

Where to Play!

• S.G. Nesbitt Memorial Arena

Community Centre

• Minden Hills Cultural Centre

• Minden Hills Museum

Agnes Jamieson Gallery

Nature's Place

Where to Explore.

• Snowdon Park

 Queen Elizabeth II Wildlands **Provincial Park** Minden Riverwalk

Panorama Park

• Minden Wild Water Preserve

Follow us on Facebook and Instagram for Upcoming Events or visit our website mindenhills.ca

1 Trail Head

Scenic Routes

Rail Trail Tour (Grey Route) Approx. 1 hours, 45 minutes - 120 km This well-paved route is full of twists, turns and piggybacks on two old rail lines throughout the Haliburton Highlands.

The Wolf Run (Pink Route) Approx. 25 minutes - 20 km You just can't leave beautiful Haliburton Highlands without experiencing Haliburton Forest and Wildlife Reserve. Featuring The Wolf Centre, hiking trails and so much more.

To North Bay

(125 km)

Minden

1. Algonquin Visitor Centre (\$) Hwy 60 (Located at Km 43) 2. Algonquin Logging Museum (\$) Hwy 60 (located at km 54.5)

3. Ragged Falls (\$) Ragged Falls Park Rd. off Hwy 60 4. Group of Seven & Tom Thomson 3971 Hwy 60, Dwight 5. Dorset Scenic Lookout Tower (\$)

1191 Dorset Scenic Tower Rd. 6. Dorset Heritage Museum 1040 Main Street, Dorset 7. Algonquin Highlands Trails Office (\$) 20130 Hwy 35 8. Hawk Lake Log Chute

1584 Little Hawk Rd

9. Haliburton Forest Wolf Centre (\$) 1095 Redkenn Drive 10. Haliburton – Stanhope Airport

Minden Village • Carnarvon

Gelert • Lochlin • Irondale

Miners Bay • Moore Falls

HALIBURTON FOREST

### **Attractions and Points of Interest**

1168 Stanhope Airport Rd. 20. Minden Hills Cultural Centre 11. Stanhope Museum 176 Bobcaygeon Rd., Minden

1123 North Shore Rd. 21. Rotary Park 12. Buttermilk Falls 7 Rotary Park Rd. & Hwy 35, Minden 22. Minden Whitewater Preserve 16946 Hwy 35, Algonquin Highlands 13. Sir Sam's Ski/Bike (\$) 1020 Bethel Rd, Minden

14. Haliburton Highlands Museum 66 Museum Rd 15. Rails End Gallery & Head Lake Park 23 York Street, Haliburton 16. Haliburton Sculpture Forest & Haliburton School of Art + Design

1054 Liswood Rd., Eagle Lake

297 College Dr., Haliburton 17. Skyline Park – Lookout Skyline Park Rd. Off Hwy 188, Haliburton 18. Haliburton Fish Hatchery 6715 Gelert Rd., Haliburton

End of Ritchie Falls Rd., Minden Hills

**ALGONQUIN** 

**Highlands East** 

**PROVINCIAL** 

**PARK** 

19. Ritchie Falls

1090 Panorama Park Road of South Lake Rd., Minden 24. Snowdon Park 3533 Haliburton County Rd. #1, Minden Hills 25. Dahl Forest Nature Reserve 1307 Geeza Rd., Minden Hills

23. Panorama Park – Lookout

26. Furnace Falls

6924 County Rd. 503, Minden Hills 27. Wilberforce Red Cross Outpost Museum 2314 Loop Rd., Wilberforce 28. Kidd Schoolhouse Museum 5375 Loop Rd., Wilberforce

Highway 62 South

continue to

Peterson Rd

turns into

County Road 10

(Elephant Lake Rd) (55 km)

58 mins

Follow to

Highway 62 North

Highway 60 West

1. Haliburton Rail Trail Haliburton

Lochlin Kinmount 2. Dorset Scenic Tower Trail 1038 Main Street, Dorse 3. Beetle Lake Trail 🥻 🍿

Log Chute Trail 1584 Big Hawk Road Crests of Kennisis 🦌 💔 1584 Big Hawk Road Circuit of Five Viewpoints (CV5) 2029 Little Hawk Road Algonquin Highlands Ridge Trail 🥻 🦸

Alven Ferguson Trail 🦒 🎷 1317 McPhail Road James Cooper Lookout Trail Across from 1242 North Shore Road Beech River Trail 1053 Dominion Rd

6. Glebe Park & Sculpture Forest \$\frac{1}{2} \text{ (i)} \text{ (i)} \text{ (i)} 66 Museum Road, Haliburton 7. Head Lake Trail and Drag River Trail 13 York Street, Haliburton 8. Haliburton Forest Hiking Trails 1305 Redkenn Road, Haliburton 9. Sir Sam's Historical Interpretive Hiking Trail –

Elephant Lake Road 11. The Homesteader Trail Loop Glamor Lake Tory Hill Park, 18666 Hwy 118

Off Loop Rd just east of Tall Pine Drive, Trail head sign is at N 45 03.308 W 078 12.495 13. Farr Road Walking Trail 🦷 🥡 Between 1082 & 1098 Farr Road

15. Prospector Trail Wilberforce -School Rd Harcourt 16. Silent Lake Provincial Park Trails 🐂 🕡 🛣 1589 Silent Lake Park Road, Bancroft

Water Street in the Village of Minden 1782 Horseshoe Lake Rd, Minden End of Snowdon Park Rd. off Gelert Rd. Minden HIlls

21. Ganaraska Hiking Trail 🥻 🍿 1115 Devils Lake Rd 22. Moosewoods Ski Trails 🤺 1603 County Road 14, Haliburton 23. Twin Lakes Ski Trails

1883 Koshlong Lake Road, Haliburton 25. Pinestone Resort Trails 4252 County Road 21, Haliburton

For detailed information on trails go to myhaliburtonhighlands.com/ hiking-trails/

Thank you to our cover image contributors! Haliburton Forest, @tegsadventure Bark Lake, Sandra Dabrowski Pancakes, @LindsayMoe



# **Trails Heads**

1035 Algonquin Outfitters Road, Dwight 4. Ridge Trail Hiking Network

Access from James Cooper, Alven Ferguson

5. Frost Centre Hiking Trails 🦒 📝 🥻 20130 HWY 35

1054 Liswood Road, Eagle Lake 📉 🧥 🧗 10. High Falls Hiking Trail 🦙 2 km north/east of Kingscote Lake Road on

12. Sucker Lake Trail

14. IB&O Rail Trail Head Farr Rd at Essonville Line

17. Minden Boardwalk & River Walk 18. Harrington Park 19. Snowdon Park 🥻 💖


20. Dahl Forest 🦒 🎷 1307 Geeza Road, Minder 1313 Twelve Mile Lake Road, Minden Hills 24. Wanakita Ski Trails

26. Abbey Gardens Trails 🥻 🕡 1012 Garden Gate Drive, Haliburton















(705) HLP-UF



SHARE THE ROAD...We're all on it together! www.cyclehaliburton.co

- Check for cyclists when opening your car door

- Yield to cyclists when making turns










*ski-doo can-am* sex-200











thestudiotour.ca





